Public Document Pack

Croydon Advisory Forum on Active, Sustainable and Accessible Transport Supplementary Agenda



Introductions (Pages 3 - 4) Members of the Advisory Forum are invited to introduce themselves to the group and briefly describe their areas of interest in relation to the Forum.

6. Proposed focus on 'Active, Sustainable, Accessible Transport Plan / Delivery Plan' (Pages 5 - 10)

To receive a presentation on the Council's early proposals for an Active, Sustainable, Accessible Transport Plan / Delivery Plan.

7. The Levelling Up Fund Bid (Pages 11 - 32)

To receive a presentation on The Levelling Up Fund Bid, and to provide early feedback as we move towards delivery.



8. Presentation on current delivery activities and the evidence underpinning (Pages 33 - 52)

To receive a presentation on Croydon's current Local Implementation Delivery Plan 2022/3 to 2024/5 and Transport for London's 'Guidance on developing Borough Healthy Streets Delivery Plans' and to provide feedback.

9. Questions and Discussion (Pages 53 - 54)

This will be a 15 minute section to address questions raised in advance of the meeting.

Katherine Kerswell Chief Executive London Borough of Croydon Bernard Weatherill House 8 Mint Walk, Croydon CR0 1EA Farah Gabdon - Democratic Services 020 8726 6000 farah.gabdon@croydon.gov.uk www.croydon.gov.uk/meetings

Agenda Item 4

Catherine Early	I'm attending on behalf of Croydon Cycling Campaign, part of the London Cycle Campaign.	
	Re outcomes – Croydon Cycling Campaign wants to be kept up to date on progress of schemes and be involved in their design.	
Susanette Mansour	Croydon Vision is focused on creating a community that protects sight	
- Croydon Vision	and reducing mild to severe sight loss for the next 100yrs.	
	Partnerships:	
	To increase community activities for people in Croydon by collaborating	
	with other disability organizations; providing transport for people to	
	access community services.	

This page is intentionally left blank

0

Active, Sustainable, Accessible Transport Plan/Delivery Plan

Heather Cheesbrough

Director of Planning & Sustainable Regeneration

Planning and Sustainable Regeneration Sustainable Communities, Regeneration & Economic Delivery





The Relevant Policy Framework

- The London Mayor's Transport Strategy (2018 & revised 2022)
- Third Local Implementation Plan (2018)
- Croydon Local Plan (2018)
- Transport Vision for Croydon (2015)
 - Croydon's Cycle Strategy 2018-2023
- Croydon's Draft Parking Policy 2023
- National Policy and Guidance



The London Mayor's Transport Strategy

- Sets the strategic direction for next 20 years
- Integration of land use and transport, and the provision of a robust and resilient public transport network
- Aims to reduce dependency on cars in favour of increased walking, cycling and public transport use



The London Mayor's Transport Strategy (MTS)

- Overarching aim is 80% of all journeys in London to be made by sustainable means (foot, by cycle or public transport) by 2041. Croydon is currently at 49%.
- Three priority themes for delivery:
- Healthy streets and healthy people
- A good public transport experience
- New homes and jobs



Third Local Implementation Plan (2018)

- Sets out Croydon's priorities and proposals to support and implement:
- the Mayor of London's Transport Strategy (MTS) objectives and priorities;
- London Plan growth objectives; and the Corporate Plan and Local Plan ambitions,
- to deliver 'Good Growth', ensuring that a future Croydon and London are not just bigger but are even better places.



This page is intentionally left blank

RECONNECTED CROYDON

1 and

nm

Croydon's Vision

Reconnect, Refresh, Revitalise and Regenerate

A thriving and prosperous place, Croydon will be a town centre greater than its sum of parts, by reconnecting cherished destinations with new audiences, communities and customers to provide a varied and dynamic offer.

Benefitting from world class education and culture and a unique local vibe; it will provide a vibrant town centre neighbourhood, to attract and build a new residential community, who will experience new concepts in leisure and retail.

Croydon will be the start-up location of choice and the place for culture, technology and innovative enterprises to thrive.



The Opportunity

Page 13

Croydon is at a turning point for deciding its future. New investment is already driving the change....

....but physical barriers threaten progress and undermine efforts for sustainable transformation.

WE DID IT! #CROYDON2023







Barriers to Growth



INCIDENCES OF CRIME (Fairfield) May 2021-April 2022 – Met Police

CROYDON www.croydon.gov.uk

Barriers to Growth

'Croydon sees most air pollution deaths in London'

1.11

SW Londoner 2021





Page

SPREAD OPPORTUNITIES AND IMPROVE PUBLIC SERVICES, ESPECIALLY IN THOSE PLACES WHERE THEY ARE WEAKEST

Skills: The intended infrastructure investment will help to unlock the anticipated further growth of the education and upskilling offer within the town centre and place these opportunities within easy reach of a much greater number of people.

Health: The interventions identified for funding in the Reconnected Croydon programme are driven in a large part by their potential impact on improving health and well-being in the borough through improved air quality, increased levels of walking and cycling and through new accessible, inclusive green and open spaces within the heart of the town centre.



Assistance

RESTORE A SENSE OF COMMUNITY, LOCAL PRIDE AND BELONGING, ESPECIALLY IN THOSE PLACES WHERE THEY HAVE BEEN LOST

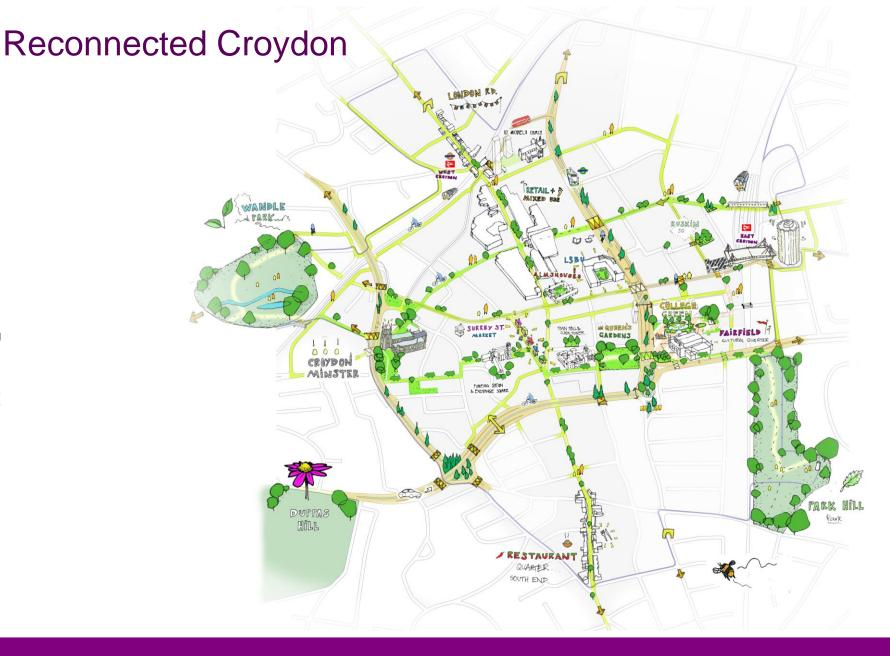
Pride in Place: Years of decline in Croydon has stripped residents and businesses of the pride they once held in the town. Through new investment in education, cultural and leisure, this pride is beginning to be restored. The reconnected Croydon programme will physically transform the town centre and act as the catalyst to reimagining it as a place of significant community and local pride.

Page

<u>_</u>

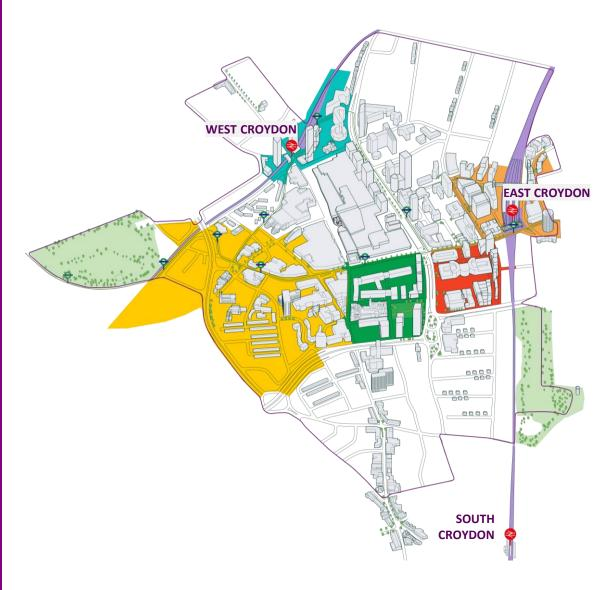
Crime: Serious crime and anti-social behaviour has long defined Croydon town centre, with particular hotspots in key areas. The public realm improvements in the reconnected Croydon programme have been specifically designed to address failures in the urban fabric which are significantly contributing to crime. The investment will unlock the wider education and enterprise opportunity for the town centre, providing new employment opportunities for local residents.



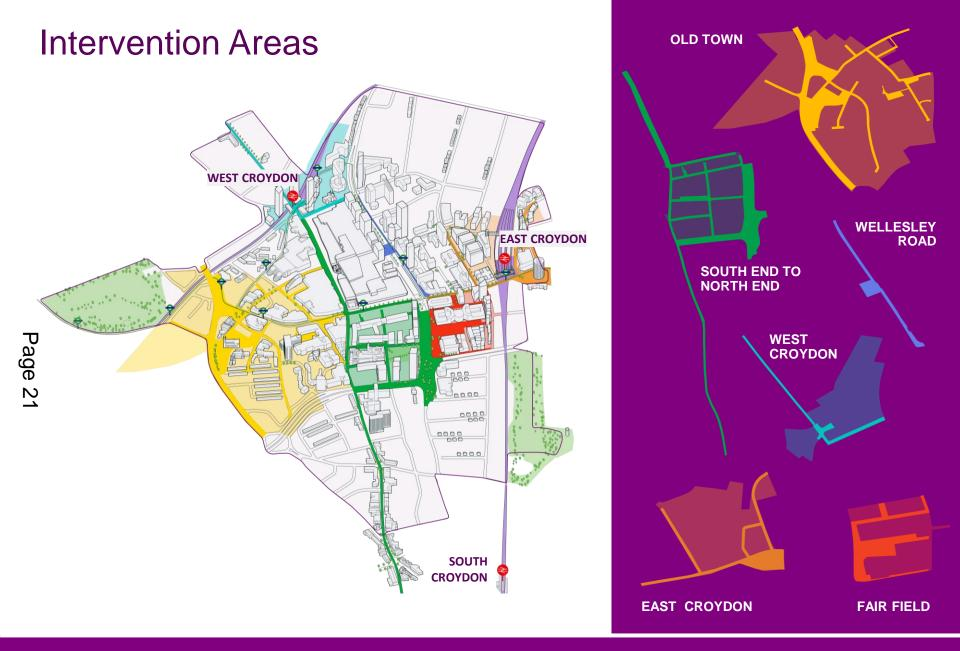














Intervention Areas

Page 22

Reeves Corner

Walking, cycling, public realm, east-west connectivity

MARROW

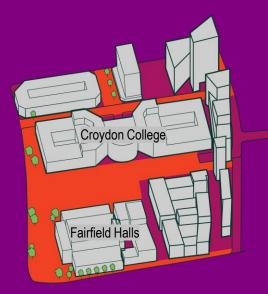
LUF request: £3.9m



OLD TOWN



Intervention Areas



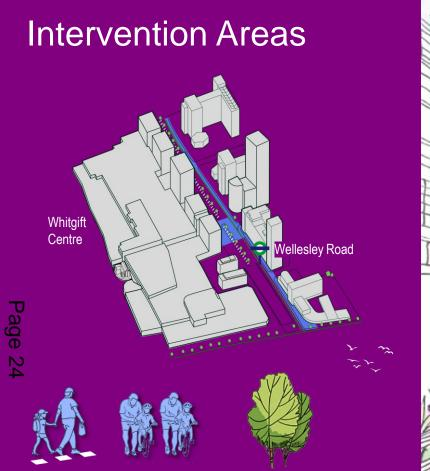
Walking, cycling, public realm

LUF request: £11.8m









Walking, cycling, environmental enhancements

LUF request: £1.4m



WELLESLEY ROAD

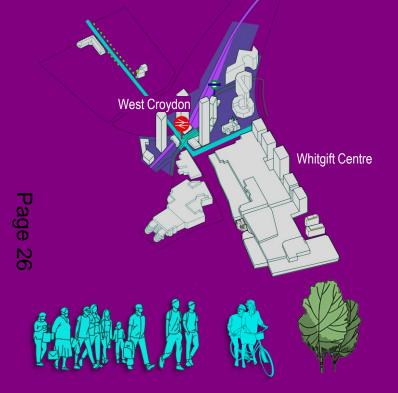




EAST CROYDON



Intervention Areas



Walking, cycling, public realm, better connectivity

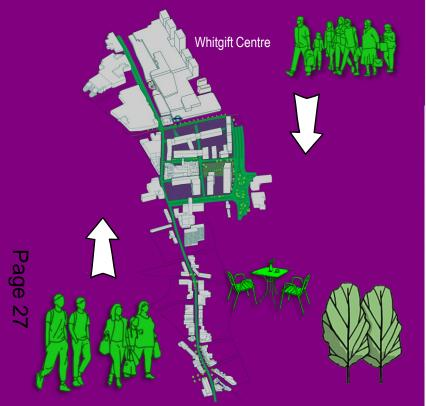
LUF request: £0.7m

Lo

WEST CROYDON



Intervention Areas



Walking, co-designed public realm improvements and way-finding

LUF request: £0.7m



SOUTH END TO NORTH END



The Ask

Project Name

Page 28

Estimated LUF request

OLD TOWN LIVEABLE NEIGHBOURHOOD	£3.9m
FAIRFIELD	£11.8m
WELLESLEY ROAD	£1.4m
EAST CROYDON	£0.5m
WEST CROYDON	£0.7m
SOUTH END TO NORTH END	£0.7m
	£19.9m



Impact

Croydon town centre is a hub of social & economic prosperity



Croydon town centre is known for being an accessible, safe and inclusive environment.



Croydon town centre is healthy, green and pleasant.



Page 29

Investors have confidence in Croydon.



Students choose Croydon's educational institutions.



Croydon becomes a residential neighbourhood of choice.



New arts and cultural programmes are attracted to Croydon town centre.



New retail, hospitality and leisure businesses choose to locate in Croydon.



Outputs & Outcomes

LUF Outputs

- Green or blue space created or improved
- Public realm created or improved
- New trees planted
- New or improved cycle ways
- Public transport improvements through bus priority measures along Wellesley Road.
- New or improved pedestrian paths
- New civic space created

Immediate Outcomes

- Improved connectivity across the town centre
- Improved environment
- · More residents cycling
- · More residents walking
- Fewer car journeys made to Croydon town centre.
- Residents, businesses and visitors are safer in Croydon town centre.
- More students attracted to study at one of Croydon town centre's educational institutions.
- More people choose to live in Croydon town centre.
- Improved connectivity east-west
 and north-south
- New footfall throughout the town centre.
- Increased accessibility to cultural and educational programmes and facilities.

LUF Outcomes

- Change in footfall
- Change in vacancy rates
- Change in perceptions of place (business, residents and visitors)
- Change in business investment
- Change in business sentiment
- Change in consumer spending
- Change in the number of students enrolling/completing FE and HE courses
- Change in the health of residents (physical and/or mental)
- Change in cycle flow
- Change in pedestrian flow
- Change in passenger experience/satisfaction
- Change in air quality
- Change in the number of visitors to cultural venues





London Borough of Culture 2023 CRO CROYDON



This page is intentionally left blank

LIP Delivery Plan and Evidence

Agenda Item

 \odot



14 December 2023

2024/5 Programme

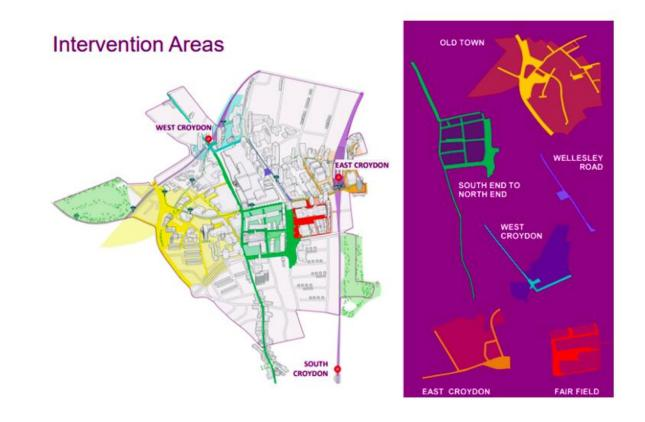
- Focus on the Mayor's Business Plan aim to Support the regeneration of Croydon's town and district centres
- Better planning and delivery
- Stronger engagement
- Delivers improvements to the public realm alongside transport and highways measures (such as crossings, cycle lanes, and bus lanes)





Local Implementation Plan Programme 24/25

- Central Croydon (£1,800,000)
- Corridors (£1,025,000)
- Neighbourhoods (£375,000)
- School Streets (£250,000)
- Road Safety (£200,000)
- Active Travel (£394,000)
- Bus Priority (£550,000)
- Cycle Parking (£100,000)
- Cycle Training (£130,000)





Central Croydon projects

- Removal of pedestrian subways and replacement with surface level crossings
- Quality of 'Streetspace' schemes upgraded with improved public realm / waiting and loading
- Improved pedestrian and cycle connections
- Bus priority / access improvements



Greening of urban motorways

nproved Station 'front doors'

ah Street improvement

w and improved public spaces

xisting crossings

Proposed crossings ubways to be removed

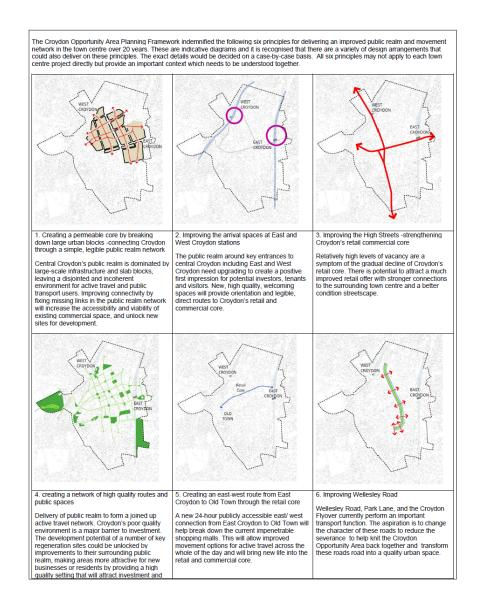
ight rai

leavy rail

CROY www.croydon.gov.uk

Central Croydon

- Schemes are underpinned by the Opportunity Area Planning Framework and Town Centre Masterplans
- Levelling Up Fund proposals being integrated with LIP Projects
- Further engagement (including Active, Sustainable and Accessible Transport Forum)





<u>East Croydon – Dingwall Road</u> Feedback via surveys on the Council's 'Get Involved' platform:

- The replacement of the semisegregated cycle track south of Lansdowne Road with a 'stepped track' / track at footway level
- Further planting of trees and other greenery
- Further loading facilities
 - Renewal / improvement of the footways (away from existing/proposed construction sites)

One-way is important in removing traffic to allow creation of Wellesley Road Crossing

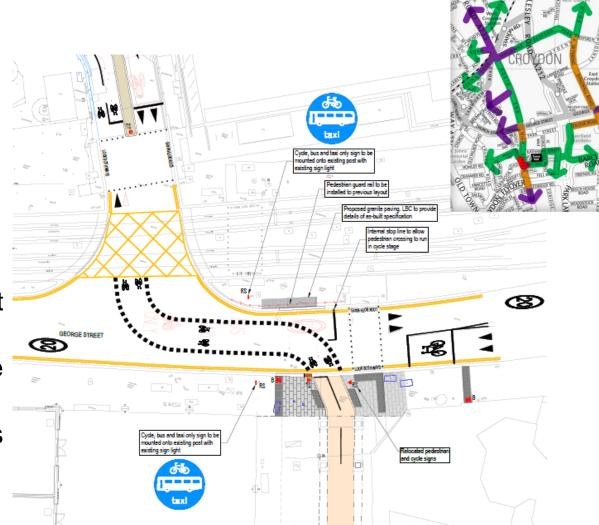




College Road / George Street

The next phase of the eastern part of the 'Cycle Ring':

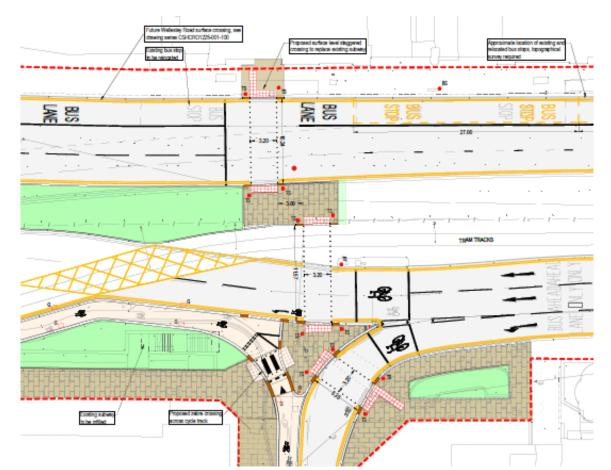
- Signalised cycle crossing on George St between Dingwall Road and College Road
- Extend the cycle track onto College Road
- Additional pedestrian safety measures
- Improvements to the George Street fence and landscaping
- Fairfield masterplan envisages College Road as a pedestrian priority space
- Further engagement / traffic orders needed.





Wellesley Road Crossing

- Removal of the Whitgift Lansdowne Road pedestrian subway
- Replacement with a surface level crossing
- Improved and extended greening proposals and repaving
- Improved cycle safety across tram tracks and connection to Dingwall Road
- Further engagement / traffic orders needed





Park Lane Crossings

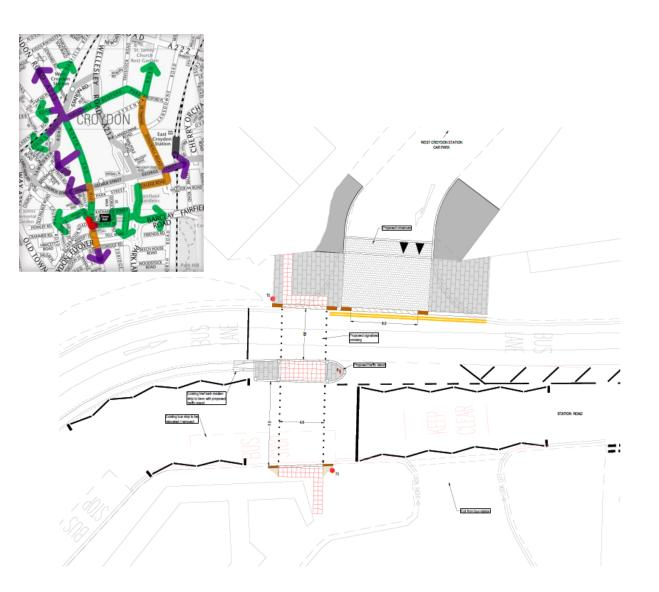
- Removal of the pedestrian subway
- Replacement with a surface level crossings
- Improved and extended greening proposals and repaving
- New cycle tracks and segregation existing shared footway / cycleways
- Further engagement / traffic orders needed (including TfL)





West Croydon Station

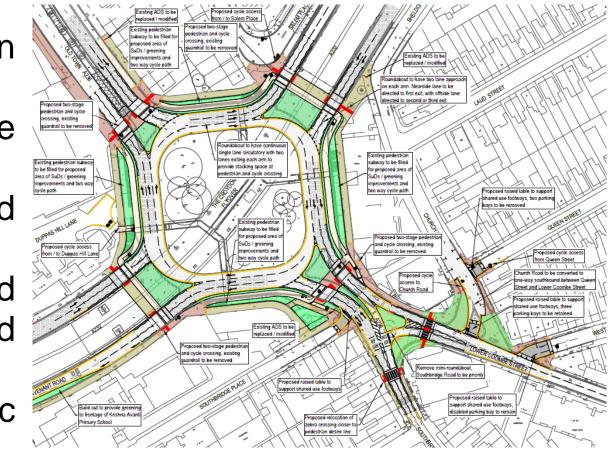
- Next phase of the northern part of the cycle 'Ring Route'.
- Pedestrian crossing across Station Road connecting West Croydon Station and Bus Station
- Improvements to West Croydon Station car park / access to London bound platforms
- Further engagement / traffic orders needed (including TfL / London Trams)





Old Town Roundabout

- Removal of the pedestrian subway
- Replacement with a surface level crossings
- Greening proposals and repaving
- New cycle tracks and segregation of existing shared footway / cycleways
- Further engagement / traffic orders needed (including TfL)





Reeves Corner

Identified in the Old Town Masterplan:

- Footway level cycle track providing extended
- Safety improvements needed (raised by London Trams)
- Improve the quality of the public realm, including the Booth Road subway and car park entrance





Old Town Cycle Contraflows

Identified in the Old Town Masterplan:

- Allow two-way cycling
- Additional parking identified
- Renew footways / improve drop crossings
- Tree planting





<u>High Street</u> Project reset:

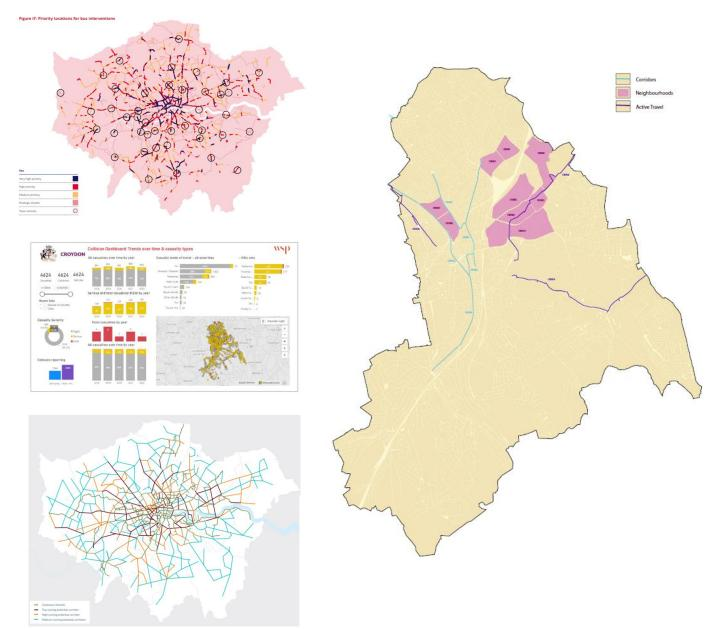
- Upgrade cycle track south of Scarbrook Road
- Tree planting / other greenery
- Improve loading facilities
- Renew footways
- Stronger engagement





Beyond the Central Croydon

- Corridors, Neighbourhoods, Active Travel and Road Safety Projects
- Integrated projects
- Better planned delivery
- TfL data
- New Road Safety data
- Stronger engagement





Brighton Road North

- Community request for pedestrian crossing from Whitgift Care Home to Sainsburys local
- Opportunity for further community engagement to develop / co-design proposals





London Road Project reset:

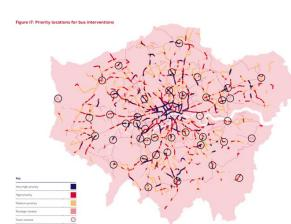
- Public realm upgrade
- Continue to promote active travel
- New zebra crossings
 proposed
- Improve bus priority, road safety, waiting and loading and parking
- Stronger engagement

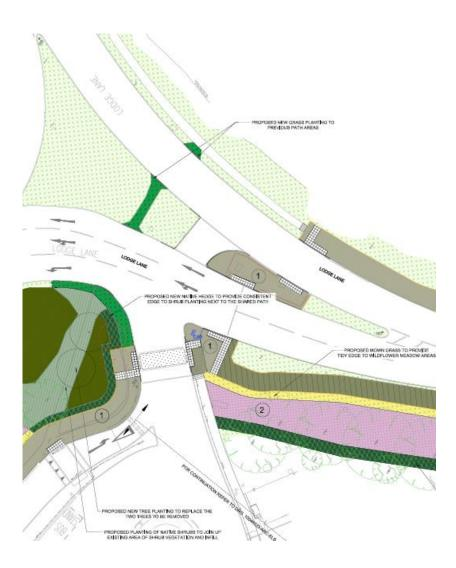




Bus Priority

- Integrated into other projects (Croydon Town Centre and Corridors)
- Freestanding project to create a new right-hand turn into Addington Village Interchange from Lodge Lane
- TfL bus data







Thank you

Tom Sweeney

Programme Manager – Strategic Transport Planning and Sustainable Regeneration Sustainable Communities, Regeneration and Economic Recovery Department



This page is intentionally left blank

Agenda Item 9

Croydon Advisory Forum for Active, Sustainable and Accessible Transport.

Name:	Question:
Dr Yusuf Ali Osman - Access Advisory Panel for Govia Thameslink Railway - Resident representative on the council's Health and Social Care Scrutiny Subcommittee and Health and Wellbeing Board.	 Will the council agree to undertaking Equalities Impact Assessments prior to implementing any future experimental orders related to transport or the physical environment? How can the council better use its own expertise such as contained within the Sensory Impairment Team to ensure that the interests of residents with disabilities are properly considered prior to any decisions being reached?
Marcus Boyle - Croydon Living Streets	3. What measures will you put in place to help LB Croydon employees to achieve good practice with regard to pavements?
	 (Photographs of bins blocking pavements can be supplied. Photographs of LB Croydon vehicles parked on pavements can be supplied.)
	5. How will you be working with delivery companies to ensure that their drivers are considerate towards the communities that they serve?
	 (Photographs of Royal Mail, DPD, Amazon vehicles parked on pavements and/or double yellow lines can be supplied.)
	 What will you do to support schools to educate parents about responsible parking and driving? (Can supply an email from Head Teacher at Cypress Primary School)
	 What will you do to support schools to ensure School Streets continue to be a success and are installed? (Currently a delay at Harris City Academy Crystal Palace. Other suggestions are Broadmead Primary, St Mary's Catholic J & I, Robert Fitzroy)
	 What plans are there to expand 20mph? Suggested roads are Church Road (SE19), South Norwood Hill, Whitehorse lane.

Questions

	10. When will there be enforcement of 20mph limits being exceeded? Particularly problematic on Auckland Road, Woodvale Avenue, Southern Avenue and Grange Road.
Charles King MBE	
- Chair of the East Surrey Transport	11. When will the pre-covid timetable be restored to reduce the gaps in the present metro timetable?
Committee representing	12. What is the progress on the "Access for All" at South Croydon?
public transport Users in Croydon, part of Sutton and	13. Now the CARS scheme has been paused. Will Network Rail still progress Step Free Access at Norwood Junction?
North East Surrey	14. On Bus diversions Why is there routes failure to use previous routes leaving whole areas without buses?
- Chair of Croydon Disability Forum	15. When will Central Croydon bus stop changes take place?
	16. What is the progress on Sutton and Croydon route changes?
	17. When will the Friday and Saturday night service be restored on route 154 now the night tube service has been restored?
	18. The Borough has continually asked for an additional stop on Purley Way Super loop SL7 when will this happen?
	19. What is the terminal stop in central Croydon for Super loop SL5 Croydon?
	20. What is the timetable for replacement Trams?